

Citation: Prist PR, Uriarte M, Fernandes K, Metzger JP (2017) Climate change and sugarcane expansion increase Hantavirus infection risk. PLoS Negl Trop Dis 11(7): e0005705. https://doi.org/10.1371/journal.pntd.0005705

Editor: Claudia Munoz-Zanzi, University of Minnesota, UNITED STATES

Received: March 16, 2017

Accepted: June 12, 2017

Published: July 20, 2017

Copyright: © 2017 Prist et al. This is an open access article distributed under the terms of the Creative Commons Attribution License, which permits unrestricted use, distribution, and reproduction in any medium, provided the original author and source are credited.

Data Availability Statement: All data are fully available without restriction: Data from baseline model is available from Open Science Framework database (DOI:10.17605/OSF.IO/U7XHP | ARK c7605/osf.io/u7xhp). Data from future model is available from Open Science Framework database (DOI 10.17605/OSF.IO/KFNG6 | ARK c7605/osf.io/ kfng6).

Funding: This work was developed within the "Interface project," supported by the São Paulo research foundation FAPESP [grant number 2013/ 23457-6]. PP was funded by the Brazilian Ministry **RESEARCH ARTICLE**

Climate change and sugarcane expansion increase Hantavirus infection risk

Paula Ribeiro Prist¹*, María Uriarte², Katia Fernandes³, Jean Paul Metzger¹

Department of Ecology, Bioscience Institute, University of São Paulo, São Paulo, São Paulo, Brazil,
Department of Ecology, Evolution & Environmental Biology, Columbia University, New York, New York, United States of America, 3 International Research Institute for Climate and Society; Earth Institute; Columbia University, Palisades, New York, United States of America

* pprist@hotmail.com

Abstract

Hantavirus Cardiopulmonary Syndrome (HCPS) is a disease caused by Hantavirus, which is highly virulent for humans. High temperatures and conversion of native vegetation to agriculture, particularly sugarcane cultivation can alter abundance of rodent generalist species that serve as the principal reservoir host for HCPS, but our understanding of the compound effects of land use and climate on HCPS incidence remains limited, particularly in tropical regions. Here we rely on a Bayesian model to fill this research gap and to predict the effects of sugarcane expansion and expected changes in temperature on Hantavirus infection risk in the state of São Paulo, Brazil. The sugarcane expansion scenario was based on historical data between 2000 and 2010 combined with an agro-environment zoning guideline for the sugar and ethanol industry. Future evolution of temperature anomalies was derived using 32 general circulation models from scenarios RCP4.5 and RCP8.5 (Representative greenhouse gases Concentration Pathways adopted by IPCC). Currently, the state of São Paulo has an average Hantavirus risk of 1.3%, with 6% of the 645 municipalities of the state being classified as high risk (HCPS risk > 5%). Our results indicate that sugarcane expansion alone will increase average HCPS risk to 1.5%, placing 20% more people at HCPS risk. Temperature anomalies alone increase HCPS risk even more (1.6% for RCP4.5 and 1.7%, for RCP8.5), and place 31% and 34% more people at risk. Combined sugarcane and temperature increases led to the same predictions as scenarios that only included temperature. Our results demonstrate that climate change effects are likely to be more severe than those from sugarcane expansion. Forecasting disease is critical for the timely and efficient planning of operational control programs that can address the expected effects of sugarcane expansion and climate change on HCPS infection risk. The predicted spatial location of HCPS infection risks obtained here can be used to prioritize management actions and develop educational campaigns.

of Education (CAPES) doctoral studentship during 2012-2013, and by FAPESP [grant number 2013/ 12515-5]. JP was funded by the National Council for Scientific and Technological Development [CNPQ, 307934/2011-0]. The funders had no role in study design, data collection and analysis, decision to publish, or preparation of the manuscript.

Competing interests: The authors have declared that no competing interests exist.

Author summary

Hantavirus, hosted by rodent species, causes HCPS, a disease with a 50% mortality rate in humans. The conversion of native vegetation to sugarcane increases the abundance of hantavirus reservoir rodent species, augmenting disease risk. Additionally, temperature also has positive effects on disease risk because it affects rodent population and the time the virus remains infectious in the environment. Here we evaluate the impacts of climate change and sugarcane expansion on HCPS risk. Expansion of sugarcane increases average HCPS risk placing 20% more people at risk for acquiring HCPS than under current conditions. Temperature anomalies increase HCPS risk even more and place 31% and 34% more people at risk (RCP4.5 and RCP8.5, respectively). Our results confirm the impacts of climate change and agriculture expansion on disease risk and highlight the need for timely and efficient planning of operational control programs in order to avoid disease propagation in the future.

Introduction

Global average temperatures are projected to increase between 1.7 and 4.8°C by the end of this century [1,2], with potential effects on human health, including mortality from extreme heat and cold, and changes in the ecology of infectious diseases [3–5]. Climatic variability and extreme weather events have profound impacts on infectious diseases since fluctuations in temperature and precipitation influence both infectious agents (such as protozoa, bacteria, and viruses) and population dynamics of their vectors (such as mosquitoes, ticks, and rodents) [3, 6–8]. Outbreaks of some diseases such as Ross River virus disease [9], malaria [10], meningitis [11] and Hantavirus Cardiopulmonary Syndrome (HCPS) [12] have been associated with climate anomalies.

At the same time, increasing evidence suggests that land cover and land use change affect disease incidence by altering the interactions, abundance, and movement patterns of hosts, vectors, and people [13,14]. For instance, outbreaks of Hantavirus, Lyme disease and tickborne encephalitis have been associated not only with climate-related changes in the density of host rodent and tick populations [15–17], but also with shifts in the extent and type of land use [17–23].

Hantavirus (*Bunyaviridae*) is a virus transmitted by small mammals [17] which causes two syndromes in humans: Hantavirus Cardiopulmonary Syndrome (HCPS), restricted to the Americas, and hemorrhagic fever with renal syndrome (HFRS) present in Eurasia and Africa [24, 25]. HCPS was first identified in 1993 in both the United States and Brazil [26, 27] and exhibits lethality rates as high as 50% [26, 28]. Unlike HFRS, a vaccine is not available for HCPS. Transmission to humans occurs through inhalation of the aerosolized form present in the urine, saliva and feces of infected rodents [29–31].

Climate conditions can influence Hantavirus host population abundance and disease transmission dynamics [32]. A number of studies in arid and semi-arid region of the U.S. have uncovered a positive association between precipitation, population size of rodent hosts and prevalence of Hantavirus [33–36]. Anomalously high precipitation increases vegetation growth, boosting rodent densities and enhancing the probability of encounters between humans and infected rodents and consequently Hantavirus transmission [12, 37]. Temperature can influence rodent abundance and disease risk by altering vegetation growth [38], reproduction and survival rates of small rodents [38–40], as well as the time the virus remains infectious in the environment [41]. The capacity of Hantavirus to survive outside its host plays a critical role in transmission dynamics [41]. High temperatures have been associated with more frequent Hantavirus outbreaks [16, 37, 42, 43], most likely because high temperature leads to greater aerosolization of the virus and higher rates of inhalation by both humans and rodents [29, 31]. There is evidence that variation in temperature, but not precipitation, affect HCPS risk in Brazil [32].

Sugarcane plantations may be also associated with increases in Hantavirus infection risk [19, 32, 44]. Experimental studies have shown that small mammal populations are frequently food-limited [45]; thus the presence of an abundant, highly nutritious food resource, such as sugarcane, with yields as high as 120 tons·year·ha–1 [46], might allow the increase and maintenance of large populations of these species, relative to other land uses, either natural or agricultural [19, 47, 48]. Furthermore, sugarcane offers protective cover for feeding, burrowing and breeding activities, throughout the year [49].

Many developing countries are expanding sugarcane plantation areas to produce biofuel, as a strategy to reduce their dependence on petroleum, to increase opportunities for the agricultural sector, and to mitigate global warming [50]. In Brazil, the creation of the pro-alcohol program, developed to replace a significant percentage of fossil-fuel consumption with ethanol produced from sugarcane [51], was triggered by an increase of 428% in oil prices in 1973 [52]. This program and the recent interest in alternative energy sources have fostered an expansion in the extent of sugarcane cultivation, making the country the world's leader in ethanol production [53] and sugarcane (~ 490 million tons per year) exports [54]. The majority of this production (~74%) comes from the southeastern region, with the state of São Paulo producing 60% of the total yield [55, 56].

The combined consequences of bio-energy expansion and climate variability and change on Hantavirus infection risk remain unexamined. Understanding how these factors impact infectious disease risk is essential to fully evaluate the actual costs of the biofuel programs and is critical for timely and efficient planning of operational control programs. In this paper we analyze how sugarcane expansion and temperature changes under two climate scenarios can potentially influence HCPS risk in the state of São Paulo by 2050. To do so, we relied on a baseline model we previously developed [32], which evaluated the effects of landscape, climate and social predictors, including historical climate and sugarcane as predictor variables, on Hantavirus risk between 1993 and 2012. In this paper, we used climate and sugarcane data derived from various scenarios (see <u>methods</u> section) to test the independent and combined effect of these two factors on HCPS risk. We hypothesize that HCPS incidence will show an increase under all scenarios because both changes in climate and sugarcane expansion are expected to increase HCPS risk through their positive effects on rodent abundance and virus survival and aerosolization, and that their combined effect can exacerbate their individual impacts.

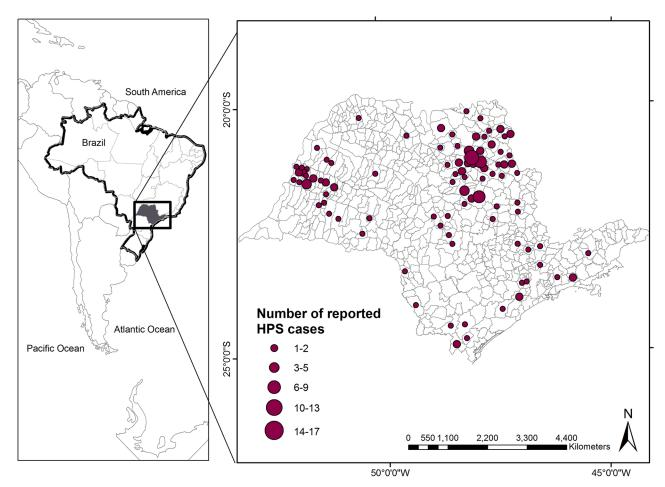
Methods

Study area

We focused our analyses on the state of São Paulo, the wealthiest Brazilian state, where HCPS was first identified in 1993 and where the risk of disease increase is particularly high, due to both sugarcane expansion and climate change. São Paulo state is located in southeastern Brazil, in an area of approximately 248,210 km² (Fig 1), and has a population of about 42 million, representing 21% of the Brazilian population [57].

Baseline model

Disease and social data. We collected HCPS incidence data (number of HCPS cases per year) at the municipality level and therefore considered the 645 municipalities that compose





https://doi.org/10.1371/journal.pntd.0005705.g001

the state as our sampling units (Fig 1). The number of reported annual HCPS cases in each municipality for the period between 1993 and 2012 is available from the Center for Epidemiological Surveillance of the State of São Paulo—CVE-SP (1993–2012), and the Health Portal SUS: http://www.saude.sp.gov.br/cve-centro-de-vigilancia-epidemiologica-prof.-alexandrevranjac/areas-de-vigilancia/doencas-de-transmissao-por-vetores-e-zoonoses/agravos/ hantavirose/dados-estatisticos. The CVE-SP compiles this information because Hantavirus infection requires mandatory notification to the local health authorities in Brazil. The data is provided by every hospital in the state. CVE-SP data include only cases recorded with clinical symptoms that have been confirmed by laboratory analysis (antibody positive). Since the majority of cases were zeroes (98.71%) or ones (1.06%), we transformed the data into a binary variable, presence/absence of HCPS per year and per municipality.

Epidemiologic data indicate that more than 70% of infected people work or live in agricultural areas, and around 93% are men over the age of twenty [58, 59]. Because the available data is relatively coarse with respect to age categories, we used the number of rural men older than 14 years in each municipality (the closest to the 20 years indicated by epidemiological data) as the population at risk for HCPS. This information was used as a predictor variable and was extracted from the Brazilian National Institute of Geography and Statistics—IBGE website (www.ibge.gov.br) and is available for 1996 and 2006. For the analyses presented here, we used population data from 1996 to predict disease incidence from 1993 to 2001, and data from 2006 to predict disease incidence from 2002 to 2012 (S1 Table).

A number of socio-economic variables can contribute to a better understanding of HCPS transmission. The human development index (HDI) is a summary measure of key dimensions of human development and can be a suitable metric of the socio-economic factors that influence HCPS risk [32]. Therefore, HDI was also included as a covariate in the model, and was extracted at municipality level from IBGE (accessible at <u>www.ibge.gov.br</u>), being available for 1991, 2000 and 2010. We used HDI data from 1991 to predict disease incidence from 1993 to 1998, data from 2000 to predict disease incidence from 1999 to 2005 and from 2010 to predict disease incidence from 2006 to 2012.

Landscape composition and configuration metrics. We used the São Paulo state forest inventory maps (i.e. habitat cover classification map—http://iflorestal.sp.gov.br/) for 2000 and 2010 to calculate two landscape metrics (percentage of cover and density of fragments) for the native vegetation cover of each municipality. Native vegetation cover data includes the two biomes of the state, the Atlantic forest [60] and the Cerrado [61]. We performed the landscape analyses in ArcGis 10.0 and Fragstats 4.2. To match this information with available disease data, we used metrics extracted from the 2000 native vegetation cover map as covariates for the incidence model for 1993–2001, and metrics extracted from the 2010 map as covariates for the 2002–2012 period.

Since the 1990s, rates of native vegetation loss have been dropping dramatically, and an increase in the rates of natural regeneration has resulted in a small increase in native vegetation cover in the state of São Paulo [62-64]. Since native habitat loss appears to have leveled off, we used the 2010 landscape metrics in evaluating future HCPS risk scenarios.

The proportion of sugarcane cultivated in each municipality was obtained from the agricultural census of the Institute of Agricultural Economics (www.iea.sp.gov.br) for the years 1993 to 2012. For the analyses presented here, we used annual agricultural data (1993 to 2012) to predict annual disease incidence from 1993 to 2012.

Current climatic variables. Current temperature and precipitation data, used in the baseline model, were obtained from the International Research Institute for Climate and Society (IRI) Data Library system (http://iridl.ldeo.columbia.edu/index.html). For more details, see [32].

Future scenarios

Sugarcane expansion. Our sugarcane expansion scenario combined data from past expansion of sugarcane with an agro-environment zoning developed for the sugar and ethanol industry (AZA, http://www.ambiente.sp.gov.br). This zoning was created to minimize social and environment impacts of sugarcane [65] and to regulate the expansion of this crop within the state [66]. We considered that sugarcane expansion in each municipality will (i) occur in the same proportion to what occurred in the last ten years (2000–2010; i.e. we are considering a *business as usual scenario*), (ii) that this expansion will occur only in pasturelands, since this is the most common transition [54, 56, 67, 68], and (iii) the expansion will occur only in three zones considered as suitable for expansion according to the AZA (S1 Fig).

Percentages of suitable and unsuitable areas for sugarcane in 2012 (the last year of our baseline model) for each municipality were extracted from the AZA map using ArcGis 10.0 and Fragstats 4.2. Percentages of pasture and sugarcane, for each municipality, were extracted from the agricultural census of the Institute of Agricultural Economics. To calculate the proportion of sugarcane expansion of the last ten years, we extracted the percentage of sugarcane for each municipality from the agricultural census of the Institute of Agricultural Economics, for the years 2000 and 2010. The difference between these two percentages was considered as the 10-year sugarcane expansion, and used as the maximum value (in percentage) of expansion for each municipality. This expansion was projected respecting the amount of suitable areas according the AZA determination and the amount of pasture, and therefore, it did not always reach the maximum value.

Climate change scenarios. The United Nations Intergovernmental Panel on Climate Change [69] defines future climate change scenarios in terms of representative concentration pathways (RCPs). The RCPs consider mitigation scenarios that assume policy actions will be taken to achieve certain greenhouse gases (GHG) emission targets [69] consistent with a wide range of possible changes in future anthropogenic GHG emissions [1]https://en.wikipedia. org/wiki/Representative Concentration Pathways#cite note-collins rcp ghg emissions-3. Radiative forcing and mitigation policies are different for each RCP scenario. In the highest GHG emission scenario, RCP8.5, radiative forcing increases throughout the 21st century before reaching a level of about 8.5 W m-2 at the end of the century. In the two intermediate scenarios, RCP4.5 and RCP6.0, radiative forcing stabilizes without overshoot at a level of 4.5 Wm-2 after 2100, while in the peak-and-decay scenario, RCP2.6, radiative forcing reaches a maximum near the middle of the 21st century before decreasing to an eventual nominal level of 2.6 W m-2 [69, 70]. Global average temperatures show a similar increase of approximately 0.3–0.7°C for the period of 2016–2035 in all four scenarios. After this period, the magnitude of the projected climate change is substantially affected by the choice of the scenario, with the highest global temperature increase estimated under RCP8.5 [71].

We chose to evaluate the impacts of the high emission scenario (RCP8.5) and the intermediate pathway (RCP4.5) until 2050. The RCP4.5 was chosen instead of RCP6.0 because the predicted emission of RCP8.5 by the end of the century is close to the emission level of the RCP6.0 [70]. Furthermore, these two scenarios are the most commonly used in climate change analysis.

A previous study showed that only temperature (and not precipitation) had a significant effect on Hantavirus infection risk in São Paulo [32]. Thus, we calculated annual and surface temperature (ts) averaged over the state of São Paulo using the two climate change scenarios (RCP4.5 and RCP8.5) and historical experiments. Historical experiments are necessary to calculate temperature anomalies (i.e., calculated with respect to each model's climatology of the current climate), relative to each model of climate change, being used as baseline. Therefore, 32 general circulation models (GCMs), common to all three experiments (historical, RCP4.5 and RCP8.5), were obtained from the Columbia University Lamont-Doherty Ocean and Climate Physics Data Library (http://strega.ldeo.columbia.edu:81/) for the state of São Paulo. The historical experiment time-series ends in 2005 in most models. Thus, a 30-year climatology was calculated for the period 1976 to 2005 to best match the observational data (20 years—1993–2012) whereas the RCP4.5 and RCP8.5 extends from 2006 to 2050. Although climate-change projections are increasing in spatial resolution, they are still not appropriate for analyzing disease patterns at scales smaller than an area of 250 x 250 km [72]. Therefore, we used the entire state of São Paulo as a basis for climate change scenarios data.

Temperature anomalies for RCP4.5 and RCP8.5 scenarios were calculated individually for each model as the difference between the future temperature predicted and the mean temperature during the 1976–2005 period of the historical experiment. We then calculated the average anomalies of all 32 models, for each scenario (RCP4.5 and RCP8.5) and included this value, in our predictions. Therefore, we ended up with one average of temperature anomalies between 2013 and 2050 of 32 models for the RCP4.5 scenario and one average of temperature anomalies of 32 models for the RCP4.5 scenario, which we used to simulate Hantavirus infection risk from 2013 to 2050. We present the results of our simulated HCPS risk due to mid-century

changes in temperature for the period 2040–2050, to diminish uncertainties in climate analysis.

To account for uncertainties in model simulations and time evolution of changes in the climate, we simulated the range of possible outcomes in HCPS risk using the mean \pm one standard deviation of all GCMs temperature anomalies (see <u>results</u> and figures in Supplementary material- S2 Fig).

Data analysis

The probability of Hantavirus infection risk in the state of São Paulo was calculated as a function of landscape, social and climatic factors using a Bayesian model, and is described in detail in [32]. Given that Hantavirus exhibits high host specificity, with each region having different reservoir host species and virus strains [73], Hantavirus transmission risk was modeled separately for Atlantic forest and Cerrado biomes. Although some geographic overlap occurs [74], Araraquara virus (ARAV) is the dominant Hantavirus in Cerrado [74], whereas Juquitiba (JUQV) is the dominant one in Atlantic forest [74]. Municipalities were assigned to Cerrado or Atlantic forest if >50% of their surface area fell inside one of the biome. The biome distribution map was obtained from IBGE (www.ibge.gov.br).

HCPS infection risk was predicted using a Bernoulli distribution and the model (baseline model) contained 7 predictor variables as fixed covariates: proportion of sugarcane, proportion of native vegetation cover, density of native vegetation patches, HDI, mean annual temperature (°C), total annual precipitation (mm), and rural male population >14 years old [32]. Risk was defined as the annual probability of HCPS infection. Municipality was included as a random effect to account for differences among these administrative units that are not captured in the fixed covariates [32]. To facilitate interpretation, all estimated parameters were standardized by centering them on their mean and dividing by two standard deviations [75].

We tested models of raw HPS incidence as well as model residuals for spatial autocorrelation using Moran's *I*. We used the spatial contiguity matrix based on the Queen's case neighborhood relation and treated each year separately. This test is commonly used and accepted as a fair evaluation of spatial autocorrelation and dependence [76], especially in disease studies [77, 78]. For all models and most years, we found no spatial autocorrelation, justifying the use of a non-spatial model.

To evaluate changes in Hantavirus infection risk, estimated probability of HCPS infection under current conditions (baseline model) was compared to the predicted probability under five scenarios: two possible future climate change scenarios (RCP4.5 and RCP8.5), one possible sugarcane expansion scenario, and the combinations of each climate scenarios and sugarcane expansion (RCP4.5 + sugarcane; RCP8.5+ sugarcane) (Table 1).

To estimate the predicted probability of HCPS infection under the five future scenarios we used the parameter estimates from the baseline model [32] and used sugarcane and climate data derived for each scenario. We made the simplifying assumption that the biological relationships governing disease transmission would remain largely unchanged over the estimation period. Uncertainty was measured using lower and upper limits of risk estimates for each scenario, derived from the 2.5% and 97.5% quantiles of the baseline model parameters for sugarcane and temperatures. Results are presented in S3 and S4 Figs. The covariates percent of native vegetation cover, number of patches, total annual precipitation, human development index, and people at risk were assumed to be the same as the covariates from the previous year, available from the baseline model (year of 2012), and were kept constant for the predictions. These are reasonable assumptions considering that trends of urban-rural migration in São Paulo are constant [79], deforestation has been drastically reduced in the state [62] and

Scenario	Average risk/ municipality	Minimum risk	Maximum risk	Standard deviation	Increase (%)
Current HCPS risk (baseline model)	1.3%	< 0.1%	46.1%	3.4	-
Sugarcane expansion	1.5%	< 0.1%	49.5%	3.6	0.25 (0-6.6)
RCP4.5	1.6%	0.1%	52.3%	3.8	0.35 (0-8.1)
RCP4.5 + sugarcane	1.6%	0.1%	52.4%	3.7	0.35 (0-8.1)
RCP8.5	1.7%	0.1%	52.7%	3.8	0.37 (08.6)
RCP8.5 + sugarcane	1.7%	0.1%	52.8%	3.7	0.37 (0-8.6)

Table 1. Average Hantavirus infection risk per municipality, and minimum, maximum, standard deviation and increase in risk values (relative to the baseline model) for the state of São Paulo, considering all 645 municipalities, for the baseline model and each scenario evaluated.

https://doi.org/10.1371/journal.pntd.0005705.t001

precipitation is not relevant for HCPS risk [32]. Despite the increase in sugarcane mechanization, manual harvest is still necessary and present in some parts of the process [80]. Additionally, skilled workers are replacing unskilled workers, while temporary workers are still being hired at the same rates as before [81]. The number of people employed in sugarcane areas is not diminishing with sugarcane mechanization.

To obtain a clear view of the probability of change in Hantavirus risk, we created a map with the change in infection risk for each scenario that was calculated using the difference between the current Hantavirus risk and the predicted risk for each scenario. We also used model simulations to generate a map of Hantavirus infection risk for the State of São Paulo for each scenario, where Hantavirus infection risk is classified as small (<5%), medium (\geq 5 and \leq 10%), high (\geq 10 and \leq 20%) and extremely high (\geq 20%). We considered that a municipality with a risk higher than 5% should be a target for preventive measures due to the high disease lethality (maps are shown in supplementary material—S5 Fig).

By associating the estimated probability of HCPS infection risk generated for each scenario (baseline model and the five future scenarios) with the at risk population for each municipality (rural men older than 14 years), we predicted current and future human exposure to HCPS. We also calculated the percent increase in the number of people that could be infected in each scenario, by comparing each scenario with the baseline (Table 2).

Results

According to our sugarcane expansion scenario, this crop cover will increase to ~30% on average in the state of São Paulo by 2050. Sugarcane area will increase from 26% to 34% in the

	Average number of people per municipality at risk for HCPS	Maximum number of people per municipality at risk for HCPS and standard deviation	Increase in the number of people in relation to current risk
Current HCPS risk	29	3482 (185)	-
Sugarcane expansion	34	3731 (199)	20%
RCP4.5	38	3940 (210)	31%
RCP4.5 + sugarcane	38	3940 (143)	31%
RCP8.5	39	3979 (212)	35%
RCP8.5 + sugarcane	39	3979 (144)	35%

Table 2. Size (indicated by number of people) and dynamic of the population at risk (average, maximum and standard deviation) averaged for all 645 municipalities of state of São Paulo for the current situation and the 5 considered scenarios of sugarcane expansion and climate change.

https://doi.org/10.1371/journal.pntd.0005705.t002

Cerrado region (11,200 to 14,500 ha) and from 23% to 31% in the Atlantic Forest region (8,200 to 11,100 ha) (S6 Fig).

Considering climate change scenarios, there is a general consensus among the 32 models evaluated, for both RCP4.5 and RCP8.5 scenarios, in the direction of the projected temperature change for the state of São Paulo, with both experiments presenting increases. Also, RCP8.5 presents a smaller variation and lower standard deviation between the 32 models analyzed than RCP4.5 models, especially from 2013 to 2050 (Fig 2). After 2050, the anomalies of RCP8.5 become larger than those from the RCP4.5 experiment, showing larger increases in temperature anomalies.

Under current conditions, the state has an average Hantavirus infection risk of 1.3%, with 6% of the municipalities classified as high risk (HCPS \geq 5%). Hantavirus infection risk increases under all scenarios evaluated (0.25% to 0.37%) (Table 1). Sugarcane expansion is the scenario that predicted the smallest increase in Hantavirus risk, with a 0.25% increase on average. The most pronounced changes are expected to occur in the west and mid-west parts of the state where almost all municipalities exhibit an increase of 1.5% in HCPS infection risk (Fig 3B). Also, sugarcane scenario will lead to a risk greater than 5% for HCPS for about 6.6% of all municipalities (43 municipalities).

Projected temperature anomalies for both climate change scenarios predicted similar average increases of HCPS in the state (0.35% for RCP4.5 and 0.37% for RCP8.5), with larger increases concentrated in the northeast region, but with RCP4.5 predicting smaller increases than RCP8.5 (Fig 3C and 3D). Moreover, there is a significant increase in the risk of infection for some municipalities that already had a high risk, especially in the mid-west region, with HCPS risk reaching 52.3% in RCP4.5 and 52.7% in RCP8.5. Under the RCP4.5 scenario there were 42 municipalities (~6.5% of the state) with a HCPS risk greater than 5%, while under the RCP8.5 scenario there were 44 municipalities (~6.9% of the state). The HCPS risk simulated using the temperature anomalies ± 1 standard deviation showed that the uncertainty of models simulations is small, and that disease risk is similar for all three experiments (mean temperature anomalies, mean temperature anomalies ± 1 standard deviation and mean temperature anomalies—1standard deviation). Therefore, our confidence interval of predictions due to temperature change analysis is narrow, showing similar and consistent trends (S2 Fig). Additionally, the confidence interval of risk estimates for most of municipalities is narrow, except for some municipalities, where upper limits are high (S3A and S3B Fig).

When combining climate change scenarios and sugarcane expansion, the average increase and the maximum HCPS risk for the state is the same as under the climate change scenarios alone (RCP4.5 and RCP8.5), showing that there is no additional effects between temperature and sugarcane. However, the increase in Hantavirus risk became more homogeneous throughout the state when considering the combined sugarcane-climate change (Fig 3E and 3F), with the inclusion of ~7% of the municipalities of the state with HCPS risk greater than 5%.

When we consider the number of people that can be infected by HCPS (based on the number of population at risk), the sugarcane expansion scenario alone presents an increase of 20%. For RCP4.5 and RCP8.5 temperature scenarios alone and combined with sugarcane expansion the number of people is the same, presenting an increase of 31% and 35% respectively (Table 2).

Discussion

In accordance to our predictions, sugarcane expansion and rising temperature will lead to increases in HCPS risk but with relatively weak effects on average. Our results suggest that climate change effects will be more severe than those from sugarcane expansion, and

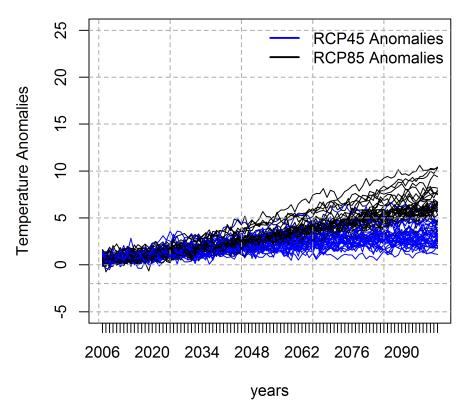


Fig 2. Temperature anomalies. Annual temperature anomalies of the state of São Paulo, from 2006 to 2100, from the 32 RCP4.5 and RCP8.5 models used in the climate change analysis.

https://doi.org/10.1371/journal.pntd.0005705.g002

surprisingly, there was no evidence of additive effects of sugarcane and climate on HCPS risk for the state.

The effects of sugarcane expansion and temperature anomalies on HCPS risk were smaller than initially expected, which may have occurred because transmission to humans is complex and involves a number of factors that are not yet fully understood, especially in the tropics. Hantavirus infection rates and prevalence in rodent populations are generally low [34]. Transmission increases in density-dependent fashion with greater intraspecific encounter rates and virus transmission at high rodent densities [7]. Consequently, the virus load in the environment and the human risk of acquiring HCPS also increases at high rodent densities [82]. However, high abundances of reservoirs alone do not guarantee that humans will become infected. To acquire HCPS, human exposure to infected rodents is also necessary, with disease transmission resulting from a combination of human behaviors (i.e., inadequate storage of grains and lack of protective measures) and, density and prevalence of reservoirs. Climate also affects virus survival and aerosolization in the environment [41]. Disease transmission to humans requires that these four main factors interact: an infected rodent; a certain abundance of reservoir rodents to proliferate the infection throughout the rodent population (in which prevalence is generally low); suitable climatic conditions in order to maintain the virus in the environment and allow its aerosolization, and a susceptible human population. Due to these complex dynamics, HCPS transmission to humans is difficult and can be considered as a rare event, with a low number of cases reported each year. However, this increase is extremely relevant given the high lethality rate of the HCPS, which is around 50% in the state.



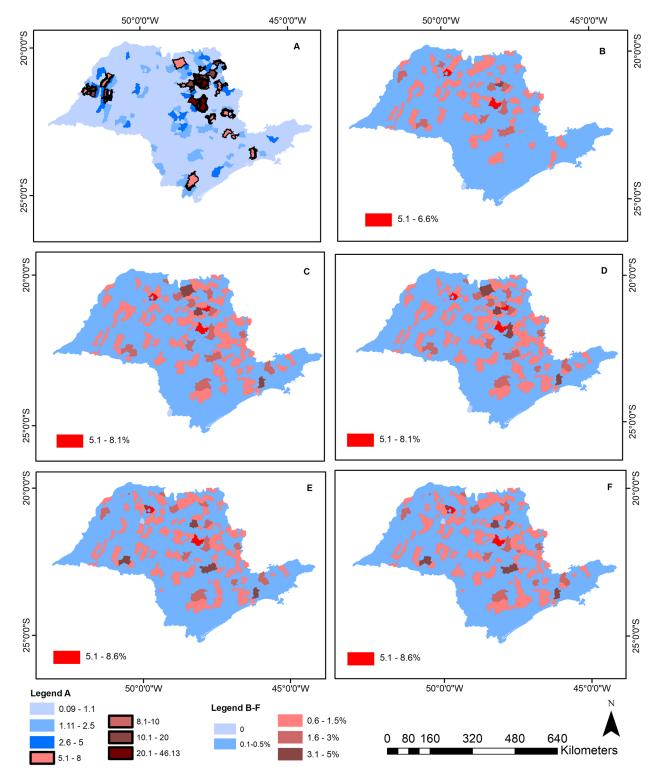


Fig 3. HPS risk maps. Current condition (baseline, A) and probability change in Hantavirus infection risk according to five scenarios: only sugarcane expansion (B), 2040–2050 temperature anomalies from the RCP4.5 (C) and RCP8.5 scenarios (D), combined effect of sugarcane expansion with RCP4.5 (E) and RCP8.5 (F) scenarios. Legend inside each map represents the change in the maximum risk for each scenario. Legend A is associated with map A and legends B-F with maps B to F.

https://doi.org/10.1371/journal.pntd.0005705.g003

Sugarcane expansion and HCPS risk

Our results confirmed previous studies showing that increases in the amount of sugarcane can augment HCPS risk [32, 44, 83]. Our scenario predicted an increase in ~6,000 ha of land occupied with sugarcane on average, for both the Cerrado and Atlantic forest regions, until 2050, forecasting increases of ~15% in HCPS risk. This expansion can be considered small, since the area planted with sugarcane in the state has tripled from 1990 to 2010, increasing from 3,000 to 9,000 ha on average for the entire state [56, 84]. Over this same time period HCPS risk in the state has also increased almost four times (382%) from 0.34 to 1.3%. Therefore, the increase in disease risk, predicted by our model and according to the expansion of sugarcane, is concordant with the historical increase in risk experienced from 1993 to 2012.

This increase in disease risk, without any change in temperature, is on average low, but can be as high as 6.6% in some municipalities. Overall our sugarcane expansion scenario predicts an increase of 20% in the number of people that can acquire HCPS. The main underlying mechanism to explain this pattern is that sugarcane provides a highly nutritious food, leading to increased recruitment and a rapid population growth of rodents [85]. Sugarcane plantations are a suitable habitat for these generalist rodent species, as Hantavirus reservoirs, supporting greater abundances of rodents than other ecosystems, whether natural or agricultural [47], with sugarcane becoming a predominant part of their diets [86].

Land-use changes also indirectly influence local temperature [87] and alter albedo and evapotranspiration, which can directly influence local climate [88]. Sugarcane plantations have cooler temperatures and more moisture than pasture and other crops, being micro-climatically more similar to areas of natural vegetation near to the soil level [87]. This microclimate changes may contribute to the increase in HCPS risk, since it makes sugarcane an even better habitat for rodents. This climate aspect can also affect the indirect path of transmission, extending the time the virus remains infectious in this environment and augmenting HCPS risk, since virus inactivation happens only in dry conditions and above 37°C [41].

Climate change and HCPS risk

Climate change scenarios predict larger increases in HCPS risk when compared with sugarcane expansion alone. Increases in temperature may be more important than sugarcane expansion, because temperature interacts with disease transmission through multiple mechanisms. Temperature positively affects vegetation growth [36, 89], leading to increases in the abundance of reservoir rodent species, since small mammal populations are food-limited [45]. Temperature also affects reproduction and survival of small rodents [36, 40], which may have a positive or negative effect depending on the magnitude of temperature change [36, 90]. In addition, temperature directly affects process of HCPS transmission, determining virus survival and aerosolization in the environment [41].

There is a lack of studies involving reservoir rodent species and Hantavirus related to HCPS and climate variables, but for HFRS, mild temperatures $(10-25^{\circ}C)$ are most favorable for breeding of reservoirs rodents [91] and for the time the virus remains infectious in the environment [41]. Increases in temperature lead to greater aerosolization of the virus and higher rates of inhalation by both humans and rodents [92]. In this way, increases in temperature may have a positive effect on reservoir rodent abundance and virus survival and aerosolization until reaching a certain threshold (around $40^{\circ}0^{\circ}CC$) from where temperature will exert a negative effect.

The relatively low magnitude of the effect of climate change on HCPS risk in our study maybe explained by the fact that temperature anomalies, until 2050, can be considered small and similar for both RCP4.5 and RCP8.5, with larger increases being observed only after 2050.

Nevertheless, it is important to highlight that increases in temperature anomalies lead to increase in HCPS risk, though small, in all the 645 municipalities of the state of São Paulo. Therefore, higher increases for disease risk are expected after 2050 if carbon emissions are not controlled and climate change mitigation actions are not successful.

Combined effect of climate change and sugarcane on HCPS risk

Individual evaluation of climate and sugarcane could have resulted in a better understanding of the individual contributions of each factor on disease risk. However, evaluating these scenarios together is a more realistic approach, given that they will occur and act together. Sugarcane expansion and temperature anomalies together showed no additionality, predicting the same average increase in HCPS risk when compared to climate change scenarios alone. This may have happened because there are multiple mechanisms through which temperature influences HCPS risk, some of which overlaps sugarcane mechanisms (i.e., effect on rodent densities). Particularly, even in conditions where rodent abundances and prevalence are high, if temperature conditions are not ideal for virus survival and aerosolization, transmission to humans will not occur. Therefore, the ability of the virus to survive outside the host is critical for the transmission within rodent populations and to humans, with temperature being one of the determining factors of this survival. This effect, may have contributed to the lack of additionality between temperature and sugarcane, since sugarcane effects will only occur when temperature conditions are also adequate.

Conservation and public health implications

Land cover and land use change are at the origin of the outbreaks of Hantavirus and can also be an important component to reduce or mitigate its spread. Given that temperature increase will lead to increases in HCPS risk, forest restoration can be an alternative to attenuate the effects of higher temperature on HCPS risk for three main reasons. First, forest regrowth, especially in tropical regions, can sequester atmospheric carbon, absorbing about 30% of all CO_2 emissions from fossil fuel burning and net deforestation [88, 93], contributing to climate change mitigation. Second, forest regeneration can mitigate the creation of warmer and drier climates in agricultural systems [88], reducing the ideal conditions for hantavirus survival. Third, increasing forest cover could also reduce HCPS risk arising from sugarcane expansion, since it would lead to increased suitable habitat for habitat specialist species, leading to a more diverse community, with decreased abundance of habitat generalist species [94], such as hantavirus reservoir species.

We note that the use of ethanol from sugarcane as a gas substitute leads to a very important reduction in greenhouse gases emissions, which can reach up to 85% [95, 96]. This is mostly due to the fact that they replace fossil fuels [97], and sequester carbon through the growth of the feedstock [98, 99], especially when pastures are converted to sugarcane fields and managed without fire [95]. The use of ethanol from sugarcane, produced in landscapes with a large amount of connected forest cover, could ameliorate disease risk, since it would increase diversity community, diminishing reservoir rodent abundance, and would contribute to climate mitigation.

Public health costs will also increase under the expected increase in temperature and sugarcane expansion. At least part of these costs should be factored into sugarcane production, including expenditures associated with rodent control, education and preventive campaigns targeting how to avoid virus inhalation and contact with infected rodents excreta. These control measures are likely to yield additional benefits since rodents are considered major pests of this crop [86], leading to a loss of 825.000 tons of sugarcane in one year in India [100]. States and municipalities considering sugarcane expansion should also plan for costs involved with educational campaigns and preventive measures, for example, educating workers and residents from rural areas about how to avoid Hantavirus inhalation and contact with infect rodents excreta. This could be crucial to avoid disease propagation to places where HCPS risk is currently low or absent. This type of information should be incorporated into the costs of land use management. Sugarcane expansion can provide a solution to one specific problem, such as supplying the oil market, but can on the other hand create a human health problem by increasing risks of acquiring HCPS.

Our results reinforce the links between climate change and rises in incidence of diseases, such as Lyme, West Nile Virus and *Echinococcus* [101–103]. These findings should be considered as an additional argument to encourage governments, companies and citizens to sign agreements and start massive campaigns in order to mitigate climate change impacts.

Final remarks

Our scenarios of future sugarcane expansion and climate change RCP4.5 and RCP8.5 predicted a low but significant increase in HCPS risk in the state of São Paulo by 2050. Despite the lack of additive effects of sugarcane and climate in HCPS risk, we suggest that prevention and mitigation actions should focus on land use planning and forest restoration programs, and by concentrating healthcare effort in areas that are predicted to be at higher HCPS risk and have a high variation in the confidence interval.

To better explore the underlying mechanisms of the observed pattern, we suggest future studies should test the effects of sugarcane production, temperature, and moisture on reservoir rodent population dynamics and on virus survival and aerosolization. Understanding those relationships is crucial to better understand HCPS transmission dynamics in different environments and situations, which is important for the effective design of preventive health strategies.

Supporting information

S1 Table. Predictors. Predictor variables included in the baseline model, years in which data is available, source data and how we modeled this information with disease data. (DOCX)

S1 Fig. The AZA. The Agro-environmental Zoning for the sugar and Alcohol Industry (AZA). The suitability classification is based on edapho-climate conditions and biodiversity protection. Source: Environment Secretary of the state of São Paulo. (DOCX)

S2 Fig. HCPS risk maps with \pm standard deviation. Map of change in Hantavirus infection risk according to four scenarios: (A) average temperature anomalies + 1 standard deviation of RCP4.5 (B) average of temperature anomalies—1 standard deviation of RCP4.5 (C) average of temperature anomalies—1 standard deviation of RCP4.5 (C) average of temperature anomalies—1 standard deviation of RCP8.5; (D) average of temperature anomalies—1 standard deviation of RCP8.5; (D) average of temperature anomalies—1 standard deviation of RCP8.5. The risk predicted by the average temperature anomalies \pm 1 standard deviation, for both RCP4.5 and RCP8.5 scenarios, showed similar patterns of trend, with both predicting the same average of increase for São Paulo state (0.36%) and a small difference in the maximum risk for some municipalities (6.8 to 7.11 for RCP4.5; and 7.37 and 7.45 for RCP8.5). They also show a similar pattern of increase with the risk predicted by the anomalies averaged of the 32 models, indicating a small range of possibilities in the predicted HPS risk and a large confidence in our predictions. (DOCX)

S3 Fig. HCPS risk lower limits. Map of lower limits of Hantavirus infection risk according to the five scenarios evaluated: (A) sugar cane expansion, (B) temperature anomalies of RCP4.5, (C) and RCP8.5 scenarios, (D) RCP4.5 and RCP8.5 scenarios combined with sugar cane expansion (D and E, respectively). (DOCX)

S4 Fig. HCPS risk upper limits. Map of upper limits of Hantavirus infection risk according to the five scenarios evaluated: (A) sugar cane expansion, (B) temperature anomalies of RCP4.5, (C) and RCP8.5 scenarios, (D) RCP4.5 and RCP8.5 scenarios combined with sugar cane expansion (D and E, respectively). Local values (municipalities) are indicated in each map, as well as maximum values for HCPS risk. (DOCX)

S5 Fig. HCPS risk maps. Map of Hantavirus infection risk according to current condition (baseline, A) and five scenarios: sugar cane expansion (B), temperature anomalies of RCP4.5 (C) and RCP8.5 scenarios (D); RCP4.5 and RCP8.5 scenarios combined with sugar cane expansion (E and F, respectively). Local values (municipalities) are indicated in each map, as well as maximum values for HCPS risk. (DOCX)

S6 Fig. Mean sugarcane cover. Mean sugarcane cover (in %) for municipalities with Cerrado and Atlantic forest vegetation in 2012 ("current") and 2050 according to our model expansion scenario (potential). Black points represent the means, and horizontal bars represent standard errors.

(DOCX)

Acknowledgments

We would like to thank all the researchers that provided insights that greatly improved previous versions, especially Luciano Verdade, Carla Gheler Costa and Katia Ferraz. We also would like to give a special thanks to the anonymous reviewers for insights and comments on manuscript, which greatly improved this article.

Author Contributions

Conceptualization: Paula Ribeiro Prist, Jean Paul Metzger.

Data curation: Paula Ribeiro Prist, María Uriarte, Katia Fernandes.

Formal analysis: Paula Ribeiro Prist, María Uriarte.

Funding acquisition: Paula Ribeiro Prist, Jean Paul Metzger.

Investigation: Paula Ribeiro Prist, María Uriarte, Katia Fernandes, Jean Paul Metzger.

Methodology: Paula Ribeiro Prist, María Uriarte, Katia Fernandes, Jean Paul Metzger.

Visualization: Paula Ribeiro Prist.

Writing - original draft: Paula Ribeiro Prist.

Writing – review & editing: Paula Ribeiro Prist, María Uriarte, Katia Fernandes, Jean Paul Metzger.

References

- Collins M, Knutti R, Arblaster J, Dufresne JL, Fichefet T, Friedlingstein P, et al. Long-term climate change: projections, commitments and irreversibility. In: Stocker TF, Qin D, Plattner GK, Tignor M, Allen SK, Boschung J, et al., editors. Climate change 2013: the physical science basis. Contribution of Working Group I to the Fifth Assessment Report of the Intergovernmental Panel on Climate Change. Cambridge University Press, Cambridge, United Kingdom and New York, NY, USA. 2013. pp.1029-1136.
- 2. IPCC. Climate change: the physical science basis. Contribution of Working Group I to the Fifth Assessment Report of the Intergovernmental Panel on Climate Change. Cambridge University Press, Cambridge, United Kingdom and New York, NY, USA. 2013.
- Kovats RS, Campbell-Lendrum DH, McMichael AJ, Woodward A, Cox JS. Early effects of climate change: do they include changes in vectorborne disease? Phil. Trans. R. Soc. Ser. B 2001; 356: 1057–1068.
- Stott PA, Stone DA, Allen MR. Human contribution to the European heatwave of 2003. Nature 2004; 432: 610–614. https://doi.org/10.1038/nature03089 PMID: 15577907
- Mills JN, Gage KL, Khan AS. Potential influence of climate change on vector-borne and zoonotic diseases: a review and proposed research plan. Environ Health Perspect. 2010; 118: 1507–1514. https:// doi.org/10.1289/ehp.0901389 PMID: 20576580
- 6. Gubler DJ, Reiter P, Ebi KL, Yap W, Nasci R, Patz JA. Climate variability and change in the United States: Potencial impacts on vector and rodent-borne diseases. Environm. Heath Perspect 2001; 109: 223–233.
- Calisher CH, Wagoner KD, Amman BR, Root JJ, Douglass RJ, Kuenzi AJ, et al. Demographic factors associated with prevalence of antibody to Sin Nombre virus in deer mice in the Western United States. J Wild Dis 2007; 43: 1–11.
- 8. Magnussom WE, Layme VMG, Lima AP. Complex effects of climate change: population fluctuations in a tropical rodent are associated with the southern oscillation index and regional fire extent, but not directly with local rainfall. Glob Chang Biol. 2010; 16: 2401–2406.
- 9. Woodruff R, Guest C, Garner MG, Becker N, Lindesay J, Carvan T, et al. Predicting Ross River virus epidemics from regional weather data. Epidemiology. 2002; 13: 384–393. PMID: 12094092
- 10. Bouma M, Dye C, van der Kaay J. Falciparum malaria and climate change in the Northwest Frontier Province of Pakistan. Am. J. Trop. Med. Hyg. 1996; 55: 131–137. PMID: 8780449
- García-Pando CP, Stanton MC, Diggle PJ, Trzaska S, Miller RL, Perlwitz JP, et al. Soil dust aerosols and wind as predictors of seasonal meningitis incidence in Niger. Environ Health Perspect 2014; 122: 679–686 https://doi.org/10.1289/ehp.1306640 PMID: 24633049
- 12. Yates TL, Mills JN, Parmenter CA, Ksiazek TG, Parmenter RR, Vande Castle JR, et al. The ecology and evolutionary history of an emergent disease: hantavirus pulmonary syndrome. Bioscience. 2002; 52: 989–998.
- McCallum H. Landscape structure, disturbance and disease dynamics. In: Ostfeld RS, Keesing K, Eviner VT, editors. Infectious disease ecology. Princeton University Press. New Jersey. pp 100–124. 2008.
- 14. Lambin EF, Tran A, Vanwambeke SO, Linard C, Soti V. Pathogenic landscapes: interactions between land, people, disease vectors, and their animal hosts. Int J Health Geog. 2010; 9: 54.
- Lindgren E. Climate and tickborne encephalitis. Cons Ecol Online 1998; 2(1): 1–14. Available: http://www.consecol.org/vol2/issl/art5/.
- Klempa B. Hantaviruses and climate change. Clin Microbiol Infect 2009; 15: 518–523. <u>https://doi.org/10.1111/j.1469-0691.2009.02848.x PMID: 19604276</u>
- **17.** Dearing MD, Dizney L. Ecology of hantaviruses in a changing world. Ann. N. Y. Acad. Sci. 2010; 1195: 99–112. https://doi.org/10.1111/j.1749-6632.2010.05452.x PMID: 20536819
- Brownstein JS, Holford TR, Fish D. Effect of Climate Change on Lyme Disease Risk in North America. Ecohealth 2005; 2(1): 38–46. https://doi.org/10.1007/s10393-004-0139-x PMID: 19008966
- de Souza RL, Moreli ML, Borges AA, Campos GM, Livonesi MC, Figueiredo LTM, et al. Natural host relationships and genetic diversity of rodent-associated hantaviruses in southeastern Brazil. Intervirology 2008; 51: 299–310. https://doi.org/10.1159/000171818 PMID: 19001829
- Suzan G, Marcé E, Giermakowski T, Armién B, Pascale J, Mills J, et al. The effect of habitat fragmentation and species diversity loss on Hantavirus prevalence in Panama. Animal Biodiversity and Emerging Diseases: Ann NY Acad Sci. 2008a; 1149: 80–83.

- Suzan G, Armien A, Mills JN, Marce E, Ceballos G, Avila M, et al. Epidemiological considerations of rodent community composition in fragmented landscapes in Panama. J Mammal. 2008b; 89: 684– 690.
- Blasdell K, François J, Chaval Y, Herbreteau V, Douangboupha B, Jittapalapong S, et al. Rodentborne hantaviruses in Cambodia, Lao PDR, and Thailand. EcoHealth 2011; 8: 432–443. https://doi. org/10.1007/s10393-011-0725-7 PMID: 22124701
- 23. Prist PR, D´Andrea PS, Metzger JP. Landscape, climate, and Hantavirus Cardiopulmonary Syndrome outbreaks. EcoHealth. In Press. https://doi.org/10.1007/s10393-017-1255-8
- 24. Terajima M, Vapalahti O, Van Epps HL, Vaheri A, Ennis FA. Immune responses to Puumala virus infection and the pathogenesis of nephropathia epidemica. Microb Infect 2004; 6: 238–245.
- Jonsson CB, Figueiredo LT, Vapalahti O. A global perspective on hantavirus ecology, epidemiology, and disease. Clin Microbiol Rev. 2010; 23: 412–441. https://doi.org/10.1128/CMR.00062-09 PMID: 20375360
- Brazilian Ministry of Health. 2013 [Internet]. http://portal.saude.gov.br/portal/saude/profissional/area. cfm?id_area=1558. Accessed 13 April 2013
- 27. CDC. HPS: Updated recommendations for risk reduction. CDC Publishing, Atlanta [Internet]. 2014. http://www.cdc.gov/mmwr/preview/mmwrhtml/rr5109a1.htm
- Macneil A, Ksiazek TG, Rollin PE. Hantavirus pulmonary syndrome United States, 1993–2009. Emerg Infect Dis. 2011; 17: 1195–1201. https://doi.org/10.3201/eid1707.101306 PMID: 21762572
- Lee HW, French GR, Lee PW. Observations on natural and laboratory infection of rodents with the etiologic agent of Korean hemorrhagic fever. Am J Trop Med Hyg. 1981; 30: 477–482. PMID: 6786119
- Muranyi W, Bahr U, Zeier M, van der Woude FJ. Hantavirus infection. J. Am. Soc. Nephrol. 2005; 16: 3669–3679. https://doi.org/10.1681/ASN.2005050561 PMID: 16267154
- Vapalahti K, Virtala AM, Vaheri A, Vapalahti O. Case-control study on Puumala virus infection: smoking is a risk factor. Epidemiol Infect. 2010; 138: 576. https://doi.org/10.1017/S095026880999077X PMID: 19781114
- 32. Prist PR, Uriarte M, Tambosi LR, Prado A, Pardini R, D'Andrea PS, et al. Landscape, environmental and social predictors of Hantavirus risk in São Paulo, Brazil. PLoS ONE 2016; 11(10): e0163459. https://doi.org/10.1371/journal.pone.0163459 PMID: 27780250
- Meserve PL, Yunger JA, Gutiérrez JR, Contreras LC, Milstead WB, Lang BK, et al. Heterogeneous responses of small mammals to an El Nino Southern Oscillation in northcentral semiarid Chile and the importance of ecological scale. J Mammal. 1995; 76: 580–595.
- Abbott KD, Ksiazek TG, Mills JN. Long-term hantavirus persistence in rodent populations in central Arizona. Emerg Infect Dis. 1999; 5: 102–112. <u>https://doi.org/10.3201/eid0501.990112</u> PMID: 10081677
- Mills JN, Ksiazek TG, Peters CJ, Childs JE. Long-term studies of hantavirus reservoir populations in the southwestern United States: a synthesis. Emerg. Infect. Dis. 1999; 5: 135–142. https://doi.org/10. 3201/eid0501.990116 PMID: 10081681
- 36. Luis AD, Gouglass RJ, Mills JN, Bjørnstad ON. The effect of seasonality, density and climate on the population dynamics of Montana deer mice, important reservoir hosts for Sin Nombre hantavirus. J Anim Ecol 2010; 79: 462–470. https://doi.org/10.1111/j.1365-2656.2009.01646.x PMID: 20015212
- Engelthaler DM, Mosley DG, Cheek JE, Levy CE, Komatsu KK, Ettestad P, et al. Climatic and environment patterns associated with hantavirus pulmonary syndrome, Four Corners region, United States. Emerg. Infect. Dis. 1999; 5: 87–94. PMID: 10081675
- Jiang G, Zhao T, Liu J, Xu L, Yu G, He H, et al. Effects of ENSO-linked climate and vegetation on population dynamics of sympatric rodent species in semiarid grasslands of Inner Mongolia, China. Can J Zool. 2011; 89: 678–691.
- **39.** Calisher CH, Mills JN, Sweeney WP, Root JJ, Reeder SA, Jentes ES, et al. Population dynamics of a diverse rodent assemblage in mixed grass shrub habitat, southeastern Colorado, 1995–2000. J Wildl Dis 2005; 41: 12–28. https://doi.org/10.7589/0090-3558-41.1.12 PMID: 15827207
- Zeier M, Handermann M, Bahr U, Rensch B, Muller S, Kehm R, et al. New ecological aspects of Hantavirus infection: A change of a paradigm and a challenge of prevention—A Review. Virus Genes. 2005; 30: 157–180. https://doi.org/10.1007/s11262-004-5625-2 PMID: 15744574
- Kallio ER, Klingström J, Gustafsson E, Manni T, Vaheri A, Henttonen H, et al. Prolonged survival of Puumala hantavirus outside the host: evidence for indirect transmission via the environment. J Gen Virol. 2006; 87: 2127–2134. https://doi.org/10.1099/vir.0.81643-0 PMID: 16847107
- 42. Tersago K, Schreurs A, Linard C, Verhagen R, Van Dongen S, Leirs H. Population, environmental, and community effects on local bank vole (*Myodes glareolus*) Puumala virus infection in an area with

low human incidence. Vector Borne Zoonotic Dis. 2008; 8: 235–244. https://doi.org/10.1089/vbz. 2007.0160 PMID: 18370592

- Clement J, Vercauteren J, Verstraeten WW, Ducoffre G, Barrios JM, Vandamme AM, et al. Relating increasing hantavirus incidences to the changing climate: the mast connection. Int J Health Geogr 2009; 8: 1. https://doi.org/10.1186/1476-072X-8-1 PMID: 19149870
- Ruedas LA, Salazar-Bravo J, Tinnin DS, Armien B, Cáceres L, García A, et al. Community ecology of small mammal populations in Panama following an outbreak of Hantavirus pulmonary syndrome. J. Vector Ecol. 2004; 29: 177–191. PMID: 15266755
- 45. Prevedello JA, Dickman CR, Vieira MV, Vieira EM. Population responses of small mammals to food supply and predators: a global meta-analysis. J Anim Ecol. 2013; 82: 927–36. <u>https://doi.org/10.1111/ 1365-2656.12072</u> PMID: 23560951
- Norman MJT, Pearson CJ, Searle PGE. The ecology of tropical food crops. Cambridge University Press; 1995. https://doi.org/10.1017/CBO9781139172479
- Gheler-Costa C, Vettorazzi CA, Pardini R, Verdade LM. The distribution and abundance of small mammals in agroecosystems of Southeastern Brazil. Mammalia 2012; 76: 185–191.
- **48.** Verdade LM, Gheler-Costa C, Penteado M, Dotta G. The impacts of sugarcane expansion on wildlife in the state of São Paulo, Brazil. Journal of Sustainable Bioenergy Systems 2012; 2: 138–144.
- 49. Parshad VR, Ahmad N, Chopra G. Effect of ecological factors on the performance of rodenticides in sugarcane. J Biosci. 1986; 5: 729–737.
- Dufey A. Biofuels production, Trade and Sustainable Development. International Institute for Environment and Development, London. 2006.
- 51. Moreira JR, Goldemberg J. The alcohol program. Energy Policy 1999; 27: 229–245.
- 52. Barros R. Energia para um novo mundo. Rio de Janeiro: Monte Castelo Ideias; 2007.
- Martines-Filho J, Burnquist HL, Vian CEF. Bioenergy and the rise of sugarcane-based ethanol in Brazil. Choices 2006; 21: 91–96.
- 54. UNICA. União da Indústria Canavieira, estatística de produção de açúcar no Brasil. [Internet] 2014. http://www.unica.com.br
- dos Santos DL, Sentelhas PC. Climate change scenarios and their impact on water balance and sugarcane yield in Southern Brazil. Sugar Tech 2014; 16(4): 356–365.
- 56. Ferreira-Filho JBS, Horridge M. Ethanol expansion and indirect land use change in Brazil. Land Use Policy 2014; 36: 595–604.
- IBGE. Instituto Brasileiro de Geografia e Estatística, "Mapeamento agrícola do estado de São Paulo, 2014. [Internet]. http://www.ibge.br.
- Pincelli MP, Barbas CSV, Carvalho CRR, Souza LTM, Figueiredo LTM. Síndrome pulmonar e cardiovascular por hantavírus. J. Pneumologia São Paulo 2003; 29: 5.
- Elkhoury MR, Mendes WS, Waldman EA, Dias JP, Carmo EH, Vasnconcelos PFC. Hantavirus pulmonary syndrome: prognostic factors for death in reported cases in Brazil. Trans R Soc Trop Med Hyg. 2012; 106: 298–302. https://doi.org/10.1016/j.trstmh.2012.01.002 PMID: 22475044
- Joly CA, Metzger JP, Tabarelli M. Experiences from the Brazilian Atlantic Forest: ecological findings and conservation initiatives. New Phyto. 2014;459–473.
- 61. Klink CA, Machado RB. Conservation of the Brazilian Cerrado. Conserv Biol. 2005; 19(3): 707–713.
- Kronka FNJ, Nalon MA, Matsukuma CK, Kanashiro MM, Ywane MSSI, Pavão M, et al. Inventário florestal da vegetação natural do Estado de São Paulo. São Paulo: Secretaria do Meio Ambiente, Instituto Florestal. 200p. 2005.
- Metzger JP, Martensen AC, Dixo M, Bernacci LC, Ribeiro MC, Teixeira AMG, et al. Time-lag in biological responses to landscape changes in a highly dynamic Atlantic forest region. Biol Conserv. 2009; 142: 1166–1177.
- Lira P. K., Tambosi L. R., Ewers R. M., Metzger J. P. (2012) Land-use and land-cover change in Atlantic Forest landscapes. For Ecol Manage. 278, 80–89.
- São Paulo. Secretaria do Meio Ambiente / Coordenadoria de Planejamento Ambiental. Projeto ambiental estratégico etanol verde. Coordenação: Secretaria do Meio Ambiente—São Paulo: SMA/ SAA. 2007.
- 66. São Paulo. Resolução Conjunta SMA 088, de 19 de dezembro de 2008 corrigida pela Resolução Conjunta SMA/SAA 006, de 24 de setembro de 2009. 2008. Diário Oficial Estadual, São Paulo, 18 dez. 2008. http://www.ambiente.sp.gov.br/etanolverde/zoneamentoAgroambiental.php
- 67. Nassar AM, Rudorff BFT, Antoniazzi LB, Aguiar DA, Bacchi MRP, Adami M. Prospects of the sugarcane expansion in Brazil: impacts on direct and indirect land use changes. In: Zuurbier P, Vande

Vooren J, editors. Sugarcane ethanol: contribution to climate change mitigation and the environment. The Netherlands: Wageningen Academic Publishers; 2008. pp 63–93.

- Sparovek G, Barreto A, Berndes G, Martins S, Maule R. Environmental, land-use and economic implications of Brazilian sugarcane expansion 1996–2006. Mitig Adapt strategies glob chang. 2009; 14: 285–298.
- Taylor KE, Stouffer RJ, Meehl GA. An overview of CMIP5 and the experiment design. Am Meteorol Soc. 2012; 485–498.
- 70. Moss RH, Edmonds JA, Hibbard KA, Manning MR, Rose SK, van Vuuren DP, et al. The next generation of scenarios for climate change research and assessment. Nature 2010; 463: 747–756. <u>https://doi.org/10.1038/nature08823 PMID: 20148028</u>
- Knutti R, Sedlacek J. Robustness and uncertainties in the new CMIP5 climate model projections. Nat Clim Change. 2013; 3(4): 369–373.
- 72. Patz JA, Campbell-Lendrum D, Holloway T, Foley JA. Impact of regional climate change on human health. Nature 2005; 438: 310–317. https://doi.org/10.1038/nature04188 PMID: 16292302
- 73. Pereira LE, Suzuki A, Bisord I, Souza RP, Souza LTM, Oshiro FM, et al. Estudo longitudinal da prevalência dos vírus Juquitiba e Araraquara em roedores das regiões da Mata Atlântica e do Cerrado do Brasil. Bol Epidemiol Paulista 2007; 4(42). 15p.
- 74. Figueiredo LTM, Moreli ML, Sousa RLM, Borges AA, Figueiredo GG, Machado AM, et al. Hantavirus Pulmonary Syndrome, Central Plateau, Southeastern, and Southern Brazil. Emerg Infect Dis. 2009; 15: 561–567. https://doi.org/10.3201/eid1504.080289 PMID: 19331732
- Gelman A, Hill J. Data analysis. Using regression and multilevel/hierarchical models. Analytical methods for social research. Cambridge University Press; 2007.
- Fortin MJ, Dale MRT, Hoef JV. Spatial analysis in ecology. John Wiley & Sons, Ltd, Chichester 2002; Vol 4; pp 2051–2058
- Khamis FG, El-Refae GA. Investigating spatial cluster of chronic diseases at governorate level in Iraq-2007. J Appl Sci. 2012; 12: 1564–1571.
- Tsai PJ. Application of Moran's Test with an Empirical Bayesian Rate to Leading Health Care Problems in Taiwan in a 7-Year Period (2002–2008). Glob J Health Sci. 2012; 4: 63–77. https://doi.org/10.5539/gjhs.v4n5p63 PMID: 22980379
- Cohen B. Urban Growth in Developing Countries: A review of current trends and a caution regarding existing forecasts. World Development 2004; 32(1): 23–51.
- Fredo CE, Olivette MPA, Caser DV, Veiga Filho AA, Roque AAO. Mecanização na colheita da canade-açúcar paulista supera 80% na safra 2012/2013. Análises e Indicadoras do Agronegócio 2014. http://www.iea.sp.gov.br/out/verTexto.php?codTexto=13463.
- 81. Baccarin JG, Gebara JJ, Júnior JCB. Expansão canavieira e ocupação formal em empresas sucroalcooleiras do centro-sul do Brasil, entre 2007 e 2009. RESR Piracicaba 2011; 49(02): 493–506.
- Khalil H, Hornfeldt B, Evander M, Magnusson M, Olsson G, Ecke F. Dynamics and drivers of Hantavirus prevalence in rodent populations. Vector Borne Zoonotic Dis 2014; 14: 537–551 https://doi.org/10.1089/vbz.2013.1562 PMID: 25072983
- Armien AG, Armien B, Koster F, Pascale JM, Avila M, Gonzalez P, et al. Hantavirus infection and habitat associations among rodent populations in agroecosystems of Panama: implications for human disease risk. Am. J. Trop. Med. Hyg. 2009; 81(1): 59–66. PMID: 19556568
- 84. IEA. Instituto de Economia Agrícola. 2015. [Internet] http://ciagri.iea.sp.gov.br/nia1/subjetiva.aspx? cod_sis=1&idioma=1
- Fitzgibbon CD. Small mammals in farm woodlands: the effects of habitat, isolation, and surrounding land-use patterns. J. App. Eco. 1997; 34: 530–539.
- **86.** Takele S, Bekele A, Belay A, Balakrishnan M. Pest status of rodents in Wonji sugarcane plantation, Ethiopia. International Journal of Ecology and Environemntal Sciences 2008; 34(2): 157–163.
- Loarie S, Lobell DB, Asner GP, Mu Q, Field QB. Direct impacts on local climate of sugar-cane expansion in Brazil. Nat clim change 2011; 1: 105–109. https://doi.org/10.1038/NCLIMATE1067
- Bonan GB. Forests and climate change: forcings, feedbacks, and the climate benefits of forests. Science 2008; 320: 1444–1449. https://doi.org/10.1126/science.1155121 PMID: 18556546
- Wang X, Piao S, Ciais P, Li J, Friedlingstein P, Koven C, et al. Spring temperature change and its implication in the change of vegetation growth in North America from 1982 to 2006. PNAS 2011; 108 (4):1240–1245 10.1073/pnas.1014425108 https://doi.org/10.1073/pnas.1014425108 PMID: 21220297
- 90. Carver S, Mills JN, Parmenter CA, Parmenter RR, Richardson KS, Harris RL, et al. Toward a mechanistic understanding of environmentally forced zoonotic disease emergence: Sin Nombre hantavirus. BioScience 2015; 65: 651–666. https://doi.org/10.1093/biosci/biv047 PMID: 26955081

- **91.** Liu J, Xue FZ, Wang JZ, Liu QY. Association of hemorrhagic fever with renal syndrome and weather factors in Junan County, China: a case-crossover study. Epidemiol Infect 2012; 1–9.
- 92. Langlois JP, Fahrig L, Merriam G, Artsob H. Landscape structure influences continental distribution of hantavirus in deer mice. Landsc Ecol. 2001; 16: 255–266.
- 93. Canadell JG, Le Quéré C, Raupach MR, Field CB, Buitenhuis ET, Ciais P, et al. Contributions to accelerating atmospheric CO₂ growth from economic activity, carbon intensity, and efficiency of natural sinks. PNAS 2007; 104: 18866–18870 https://doi.org/10.1073/pnas.0702737104 PMID: 17962418
- Umetsu F, Pardini R. Small mammals in a mosaic of forest remnants and anthropogenic habitats evaluating matrix quality in an Atlantic Forest landscape. Landsc Ecol. 2007; 22: 517–530.
- 95. Macedo IS, Seabra JEA. Mitigation of GHG emissions using sugarcane bioethanol. In: Zuurbier P, Vooren JV (eds.) Sugarcane ethanol. Contributions to climate change mitigation and the environment. 2008; chapter 4, pp.91–111.
- **96.** Börjesson P. Good or bad bioethanol from a greenhouse gas perspective—what determines this? Appl. Energy 2009; 86: 589–594.
- Kartha S. Environmental effects of bioenergy. In: Hazell P, Pachauri RK, editors. Bioenergy and agriculture: promises and challenges. 2020 Vision Focus 14. International Food Policy Research Institute, Washington DC, USA, Energy and Resources Institute, New Delhi, India. 2006.
- Wang M, Saricks C, Santini D. Effects of fuel ethanol use on fuel-cycle energy and greenhouse gas emissions. Center for Transportation Research, Energy Systems Division, Argonne National Laboratory, Argonne, IL. 39pp. 1999.
- Macedo IS, Lima MR, Leal V, Silva JEA. Assessment of greenhouse gas emissions in the production and use of fuel ethanol in Brazil. Government of the State of São Paulo, São Paulo, Brazil. 32pp. 2004.
- 100. Rao AMKM. Rodent problems in India and strategies for their management. pp-203–212. In: Singleton GR, Hinds LA, Krebs CJ, Spratt DM, editors. Rats, mice and people: rodent biology and management. Australian Center of International Agricultural Research, Cranberra. 2003.
- 101. Thevenet PS, Jensen O, Drut R, Cerrone GE, Grenóvero MS, Alvarez HM, et al. Viability and infectiousness of eggs of *Echinococcus granulosus* aged under natural conditions of inferior arid climate. Vet Parasitol 2005; 133: 71–77 https://doi.org/10.1016/j.vetpar.2005.05.048 PMID: 15994009
- 102. Ogden NH, St-Inge L, Barker IK, Brazeau S, Bigras-Poulin M, Charron DF, et al. Risk maps for range expansion of the Lyme disease vector, *Ixodes scapularis*, in Canada now and with climate change. Int J Health Geogr. 2008; 7: 24. https://doi.org/10.1186/1476-072X-7-24 PMID: 18498647
- Hahn MB, Monaghan AJ, Hayden MH, Eisen RJ, Delorey MJ, Lindsey NP, et al. Meteorological conditions associated with increased incidence of West Nile Virus disease in the United States, 2004–2012. Am. J. Trop. Med. Hyg. 2015; 92: 1013–1022. <u>https://doi.org/10.4269/ajtmh.14-0737</u> PMID: 25802435